Appendix H-Visual montages of Viewpoints

This appendix includes the visual montages at each viewpoint assessed. Full documentation associated with the assessment of the visual and landscape impacts of the proposal is available at the following link:

https://planning.hants.gov.uk/Planning/Display/33619/007#undefined.

Viewpoint 1 – Binsted Recreational Ground



Viewpoint 2 – Footpath North East of Binsted



Viewpoint 3a - St Swithun's Way nr Jenkyn Place



Viewpoint 3b - St Swithun's Way nr Pax Hill



Viewpoint 4 – Froyle Mill Bridge



Viewpoint 5 - Hawbridge Farm



Viewpoint 6 - Wyck - view footpath



Viewpoint 7 – Brockham Hill Lane




Viewpoint 8 - Junction of New Lane & St Swithun's Way




Viewpoint 9 - Froyle Park, Upper Froyle



Viewpoint 10 - Public footpath, north of Malms House



Viewpoint 11 - Hangers Way, East Worldham



Viewpoint 12 – Footpath, St Mary's Ch, Newton Valance



Viewpoint 13 - St Swithun's Way, west of Bonham's Farmhouse



Viewpoint 14 - St Swithun's Way, west of Upper Froyle



Viewpoint 16 - Bus Stop, A31 (Cuckoo's Corner)



Viewpoint 17 – A31, near Hen & Chicken PH




Viewpoint 18 – Public footpath, off Clay Lane



Viewpoint 19 – Public footpath off Howard's Lane



Viewpoint 21 – Public footpath, eastern edge of Alton



Viewpoint 24 - St Swithun's Way, Roundwood



Viewpoint 25 – Showcroft Lane




Viewpoint 26 – Neatham Down




SDNP Viewpoint 1 - Footpath south of Hay House




SDNP Viewpoint 2a - Footpath south of Hay Farm



SDNP Viewpoint 2b - Footpath south of Hay Farm



SDNP Viewpoint 3 - Footpath near Manor Farm




SDNP Viewpoint 4 - Footpath east of West Worldham



SDNP Viewpoint 5 – Writers Way, West Woldrum



SDNP Viewpoint 6 – Noar Hill



SDNP Viewpoint 7 – Selbourne

